Neighborhood Transit Diagrams Take RTD buses and trains to DSST: Cedar

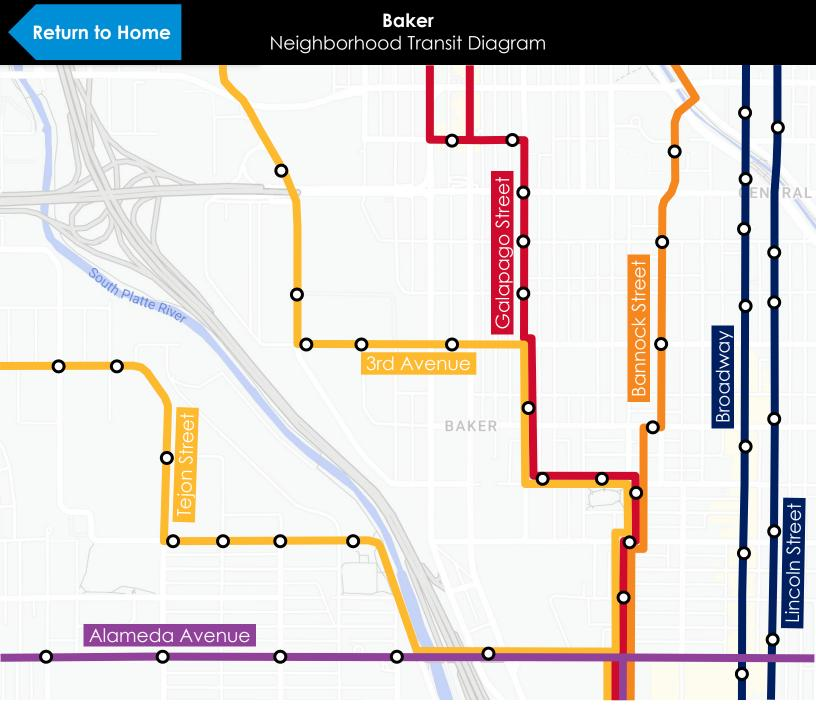
Select a Neighborhood Baker Belcaro/Cory-Merrill Country Club/Congress Park/Cheesman Park Five Points/Near Northeast/RiNo Hampden/University Hills/Goldsmith Hilltop/Lowry Platt Park/Rosedale Ruby Hill Southmoor Park/Denver Tech Center Speer/DSST: Cedar Area University Park Virginia Village/Washington Virginia Vale/Windsor Washington Park West

Or Select Additional Information

Route Index Fare Information

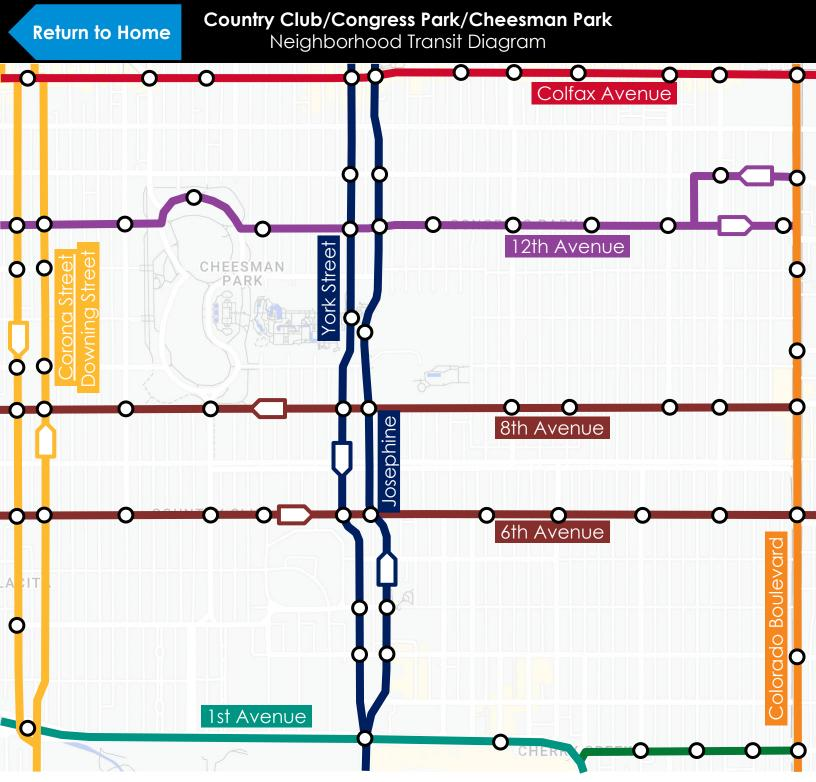
Please refer to rtd-denver.com for most accurate information

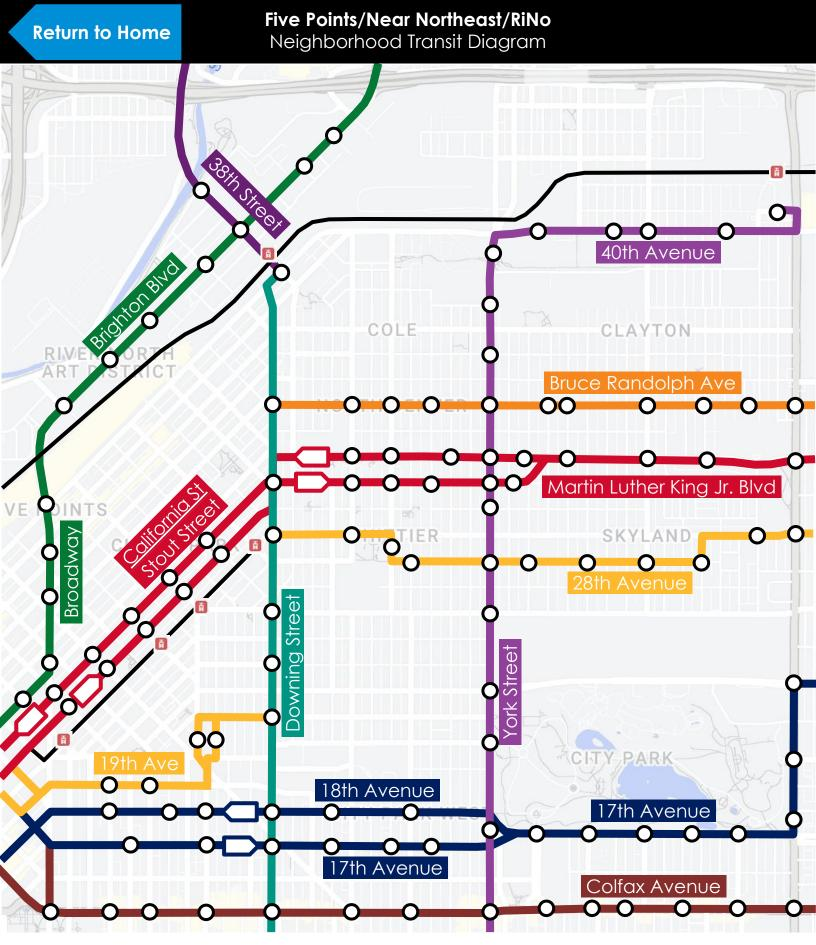
Revised July 22nd, 2023 Using schedule data from May 28th, 2023 Please be advised of several planned disruptions to E, H, & R Line Light Rail Please understand that schedule data does not reflect actual timeliness of the service The creator of this document is not affiliated or associated with DSST or the RTD and is providing this document as courtesy The opinions presented in this courtesy document do not reflect those of DSST of the RTD. All opinions belong to the creator



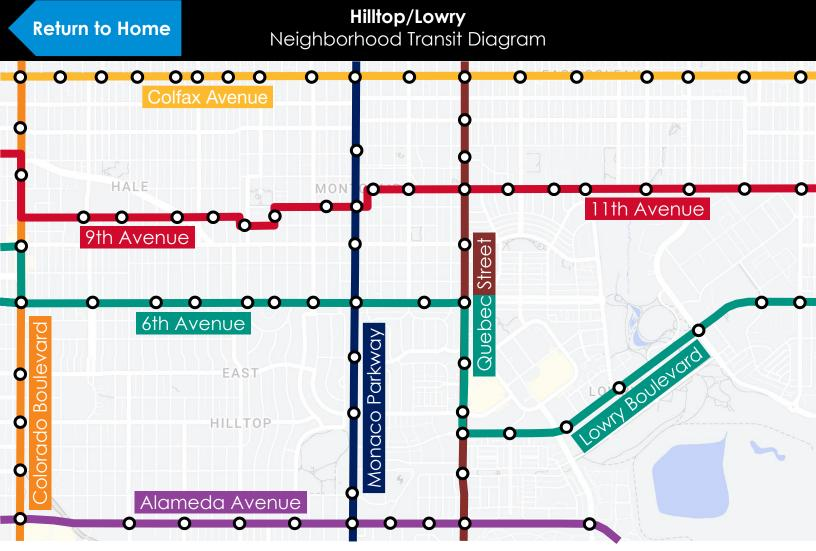
Belcaro/Cory-Merrill Neighborhood Transit Diagram

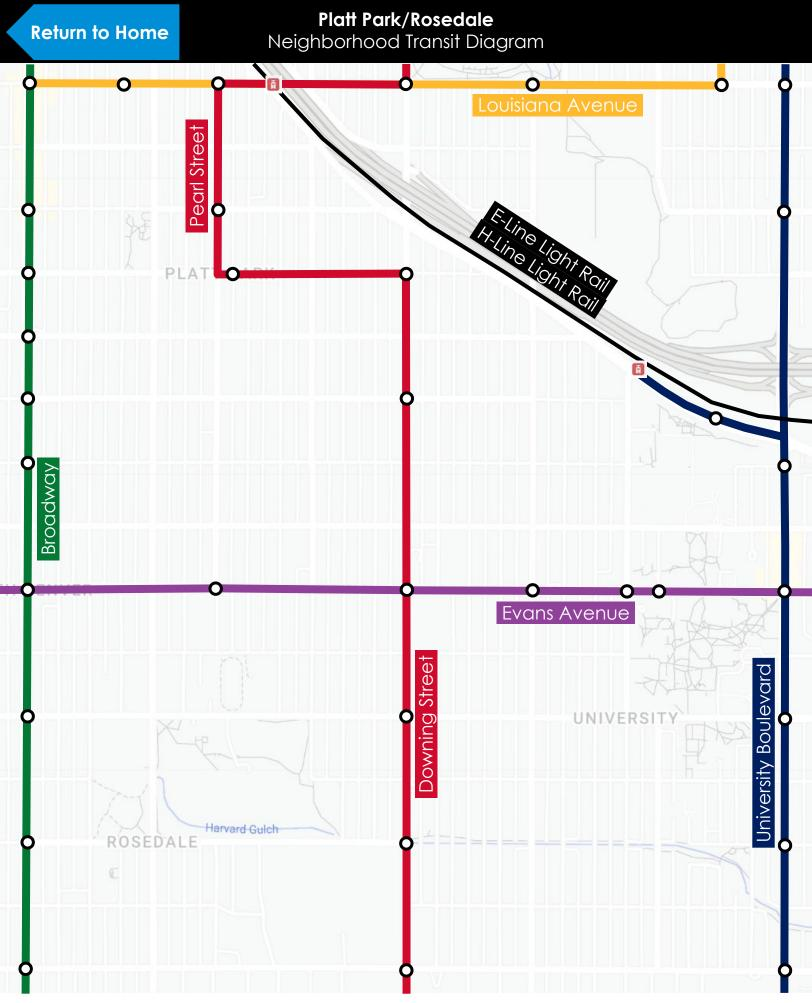






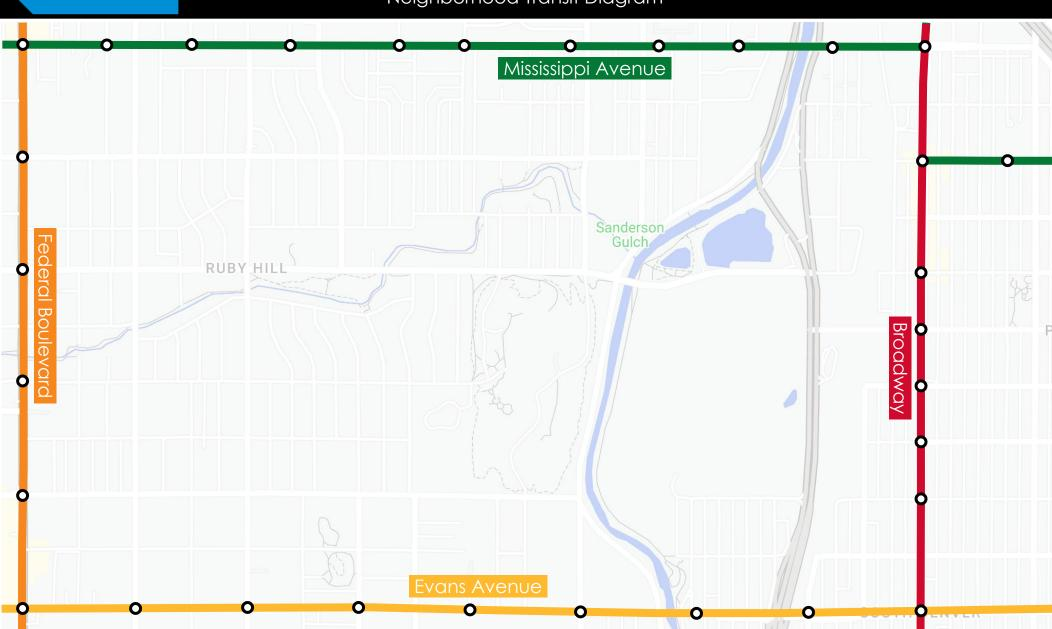


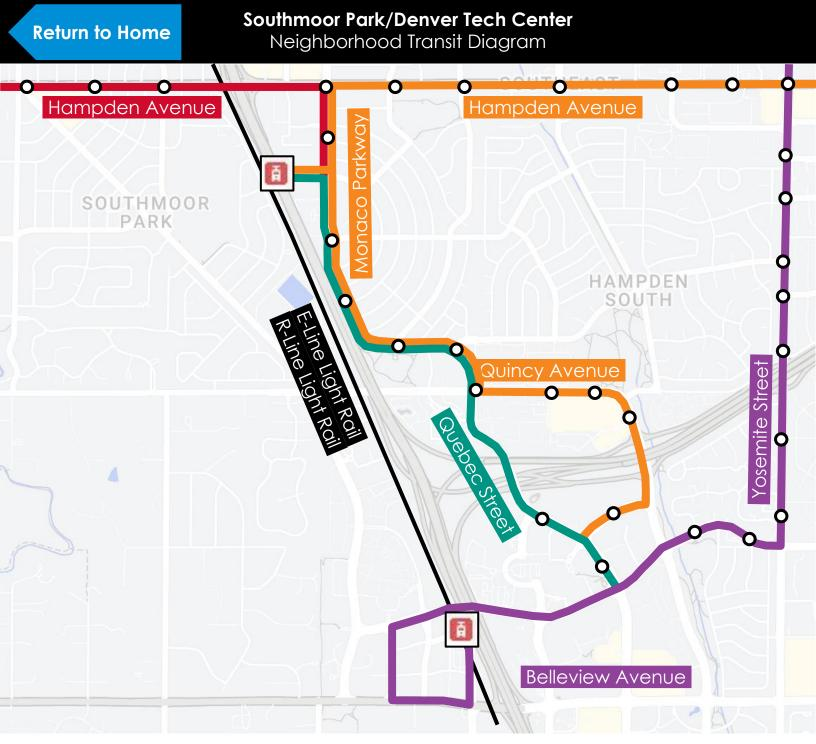


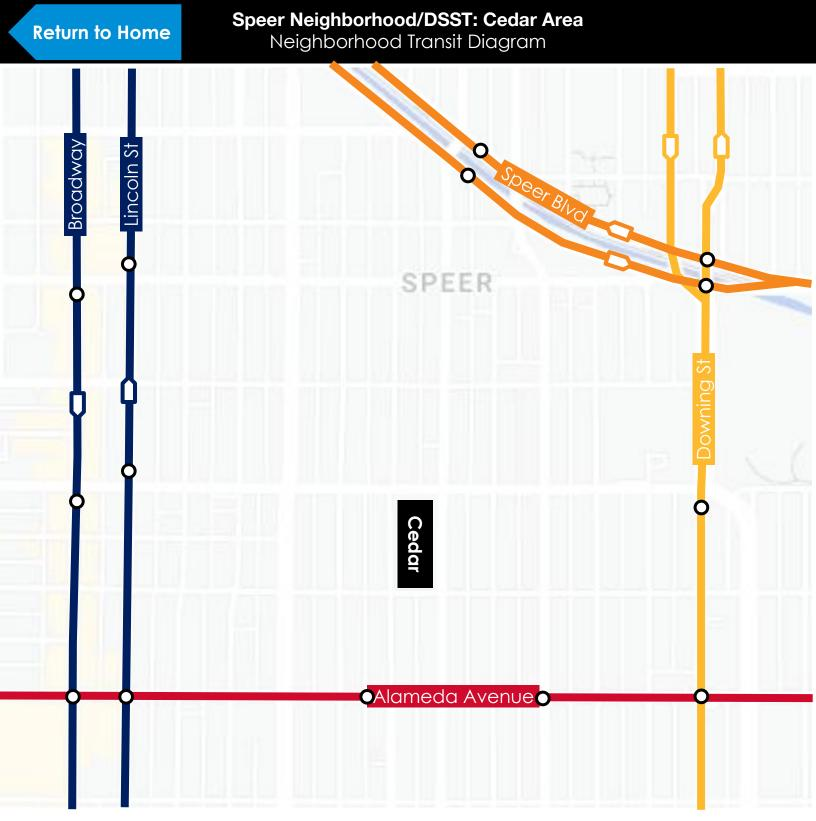


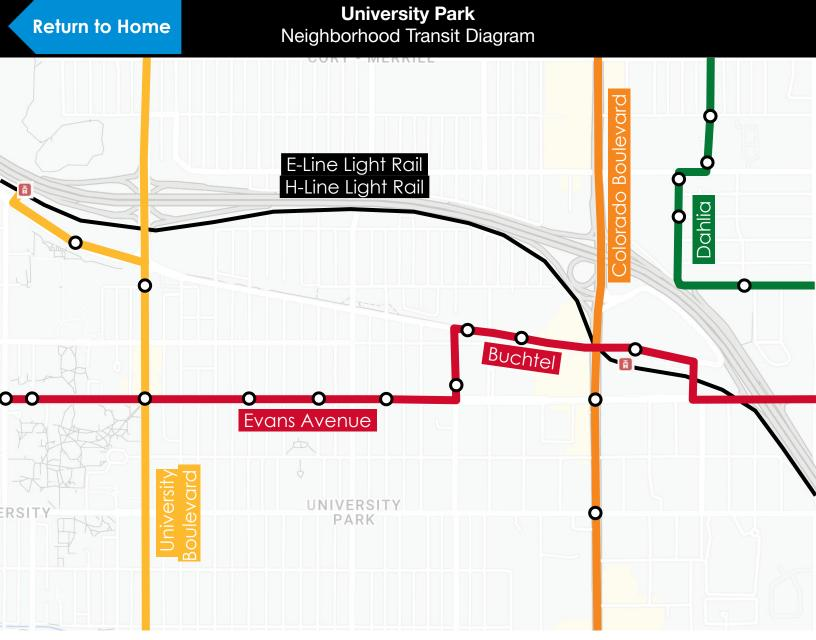


Return to Home







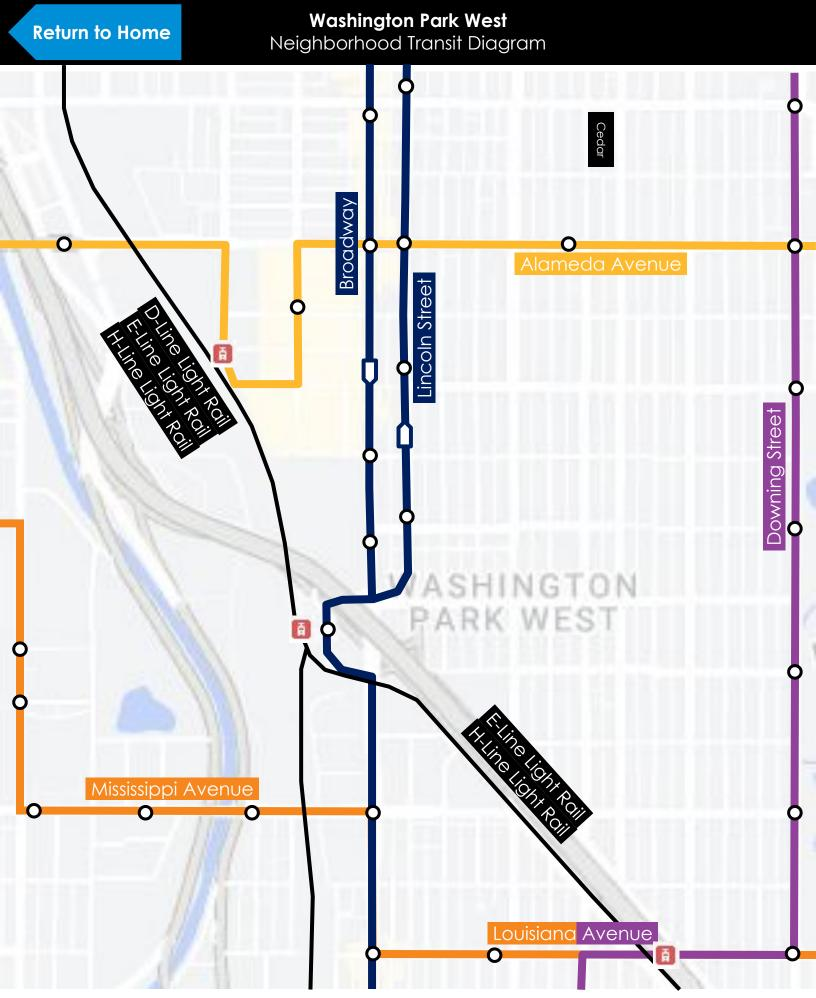


Return to Home

Virginia Village/Washington Virginia Vale/Windsor Neighborhood Transit Diagram



Visit **app.rtd-denver.com/nextride/plan** for schedule and planning information Visite **app.rtd-denver.com/nextride/plan** para obtener información sobre horarios y planificación



This page lists transit routes easily accessible from DSST: Cedar

RTD Transit Routes

Alameda Corridor Routes **Broadway Corridor Routes Downing Street Routes Speer Corridor Routes**

Route 3 Alameda Avenue

Connects Lakewood, Denver, and Aurora making all stops

Cedar students can board Route 3 at the following locations: Alameda Ave & Pearl St (N) Alameda Ave & Pearl St (S)

From Aurora/Lowry/Hilltop | To Barnum/Westwood/Lakewood From Barnum/Westwood/Lakewood | To Hilltop/Lowry/Aurora

Expect a Route 3 bus once per hour.

Westbound buses arrive/depart at around :45 minutes past the hour Eastbound buses arrive/depart at around :55 minutes past the hour

Route 3L Alameda Limited

Connects Downtown Denver, Lowry, Hilltop, and Aurora making only a few stops These buses save around 5-10 minutes on most journeys compared to Route 3

Cedar students can board Route 3L at the following locations: Speer Blvd & Washington St (N) Westbound Stop From Aurora/Lowry/Hilltop Speer Blvd & Washington St (S) Eastbound Stop To Hilltop/Lowry/Aurora

Westbound Stop

Eastbound Stop

Expect a Route 3L bus at the following times: Westbound buses arrive at 6:38 am, 7:38 am, and 8:38 am Eastbound buses depart at 3:22 pm, 4:22 pm, and 5:23 pm Use Route 3 at all other times

This page lists transit routes easily accessible from DSST: Cedar

RTD Transit Routes

<u>Alameda Corridor Routes</u> <u>Broadway Corridor Routes</u> <u>Downing Street Routes</u> <u>Speer Corridor Routes</u>

Route 0 Broadway

Connects Downtown Denver, Englewood, and Highlands Ranch via Broadway making all stops.

Cedar students can board Route 0 at the following locations:

Lincoln St & Bayaud Ave Lincoln St & Alameda Ave Broadway & Bayaud Ave Broadway & Alameda Ave Northbound Stop Northbound Stop Southbound Stop Southbound Stop From HR/Englewood/Broadway Station | To Downtown From HR/Englewood/Broadway Station | To Downtown From Downtown | To Broadway Station/Englewood/HR From Downtown | To Broadway Station/Englewood/HR

Expect a Route 0 bus every 15-minutes or less

Route OL Broadway Limited

Connects Broadway Station making only a few stops These buses save around 2-3 minutes on most journeys compared to Route 0

Cedar students can board Route 0L at the following locations:			
Lincoln St & Alameda Ave	Northbound Stop	From Broadway Station	(6am-9am ONLY)
Broadway & Alameda Ave	Southbound Stop	To Broadway Station	(3pm-6pm ONLY)

Expect a Route 0L bus every 15-minutes or less during the selected times ONLY Use Route 0 at all other times

This page lists transit routes easily accessible from DSST: Cedar

RTD Transit Routes

<u>Alameda Corridor Routes</u> <u>Broadway Corridor Routes</u> <u>Downing Street Routes</u> <u>Speer Corridor Routes</u>

Route 12 Downing Street

Connects Downtown Denver and Englewood via Downing St making all stops.

Cedar students can board Route 12 at the following locations:

Downing St & Bayaud Ave (E) Northbound Stop Downing St & Bayaud Ave (W) Southbound Stop From Englewood/South Denver | To Capitol Hill/North Denver From Capitol Hill/North Denver | To Englewood/South Denver

Expect a Route 12 bus every 30-minutes Northbound buses arrive/depart at around :10 and :40 minutes past the hour Southbound buses arrive/depart at around :25 and :55 minutes past the hour

This page lists transit routes easily accessible from DSST: Cedar

RTD Transit Routes

<u>Alameda Corridor Routes</u> <u>Broadway Corridor Routes</u> <u>Downing Street Routes</u> <u>Speer Corridor Routes</u>

Route 83D Cherry Creek/S Quebec Way Limited

Connects Downtown Denver, Washington Virginia Vale, Indian Creek, and S Quebec Way via Leetsdale Dr and Parker Rd

Cedar students can board Route 83D at the following locations: Speer Blvd & Washington St (S) Eastbound Stop Speer Blvd & Washington St (S) Eastbound Stop

> Expect a Route 83D bus every 30-minutes during the selected times ONLY. 6am-9am Westbound buses arrive/depart at around :05 and :35 minutes past the hour Eastbound buses arrive/depart at around :00 and :30 minutes past the hour 3pm-6pm Westbound buses arrive/depart at around :15 and :45 minutes past the hour

Eastbound buses arrive/depart at around :25 and :55 minutes past the hour Use Route 83L at all other times

Route 83L Cherry Creek/Parker Road Limited

Connects Downtown Denver, Washington Virginia Vale, Dayton Triangle, and Aurora via Leetsdale Dr and Parker Rd

Cedar students can board Route 83L at the following locations: **Speer Blvd & Washington St (N)** Westbound Stop **Speer Blvd & Washington St (S)** Eastbound Stop To Hilltop/Lowry/Aurora

> Expect a Route 83L bus every 30-minutes. 6am-Noon Westbound buses arrive/depart at around :20 and :50 minutes past the hour Eastbound buses arrive/depart at around :15 and :45 minutes past the hour Noon-6pm

> Westbound buses arrive/depart at around :00 and :30 minutes past the hour Eastbound buses arrive/depart at around :10 and :40 minutes past the hour

Return to Home

Fare Information



July–August 2023

Just hop on board the bus or train!



Ride RTD buses and trains for FREE on all routes until Aug 31.

Youth Standard Fares: (5-19)

- \$0.90 Local
- \$1.80 Local Day Pass
- \$1.60 Regional
- \$3.20 Regional Day Pass

Regional fares apply to buses that are designated by a letter (AT) or a number followed by an X (120X) Regional fares apply to select train journeys, information on fare zones is located on signage by all ticket vending machines

Youth Free Fares: (5-19) Beginning later* all youth ride FREE on all RTD routes

*This policy is currently pending approval. Either September 2023 or January 2024. Please confirm with rtd-denver.com before travelling on RTD services.